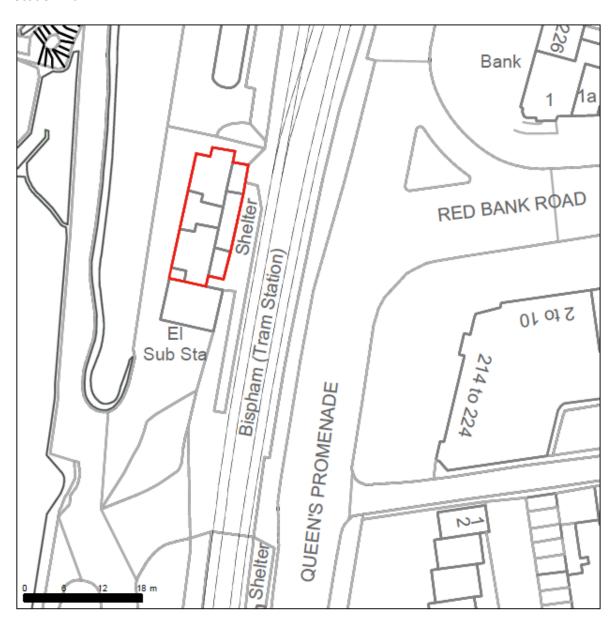
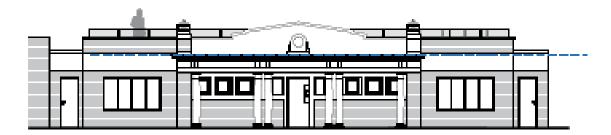
# 21/1013 - Plans

# **Location Plan**

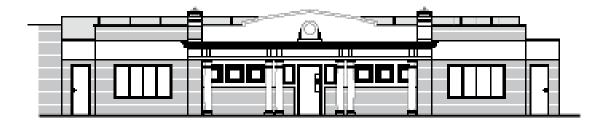


### **Previously Approved Plans Compared to Proposed Plans**

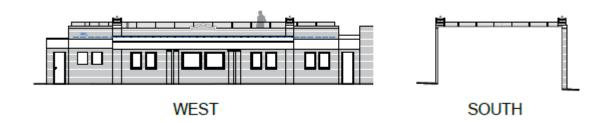
Previously Approved East (Front) Elevation:




Proposed East (Front) Elevation:



Previously Approved West (Rear) and South Elevations:



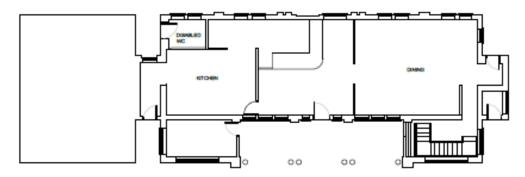
Proposed West (Rear) and South Elevations:



Previously Approved and Proposed North Elevation:

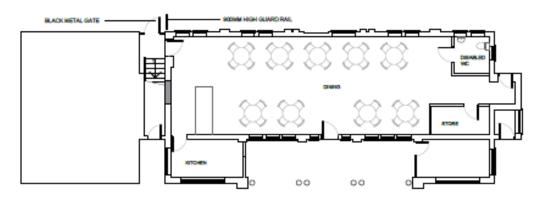


# Previously Approved Ground Floor Plan:




APPROVED GROUND FLOOR PLAN 1:100

# Proposed Ground Floor Plan:



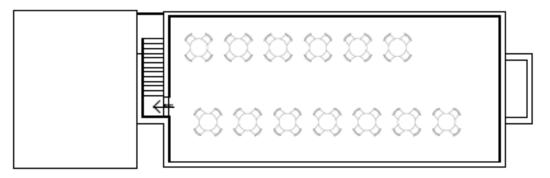
PROPOSED GROUND FLOOR PLAN

Previously Approved First Floor Plan:



APPROVED FIRST FLOOR PLAN

### Proposed Floor Plan:



PROPOSED FIRST FLOOR PLAN

# Photographs of Site



Front elevation viewed from Red Bank Road



Rear (west) elevation of building



Recess between tram station building and substation building where staircase will be positioned